



# Biodiversity Observation in the ASEAN Region

**BISS WorkPlan 2012 - 2015** 



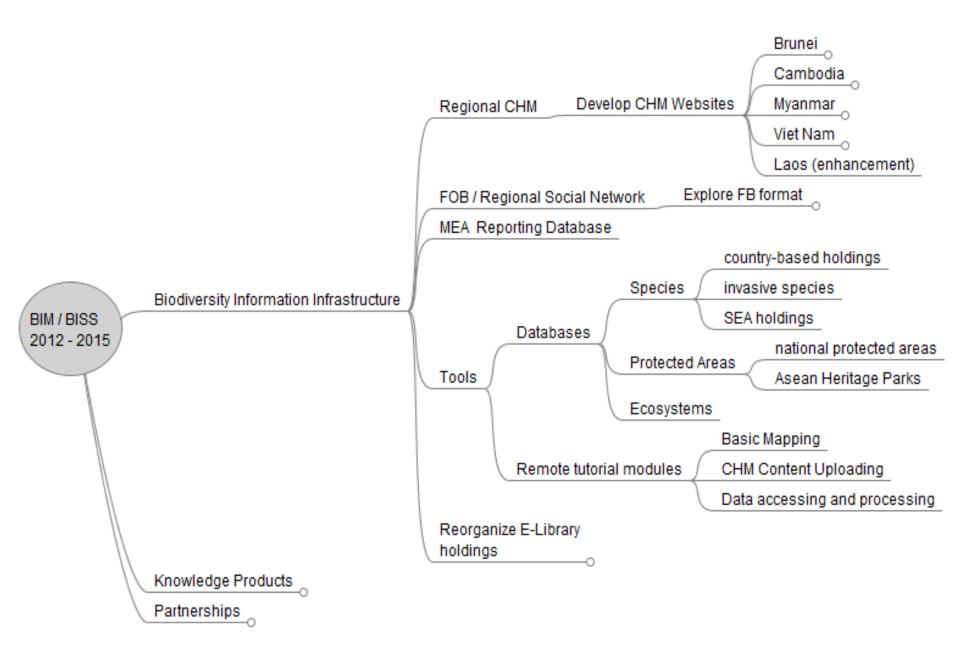
BIM / BISS
2012 - 2015

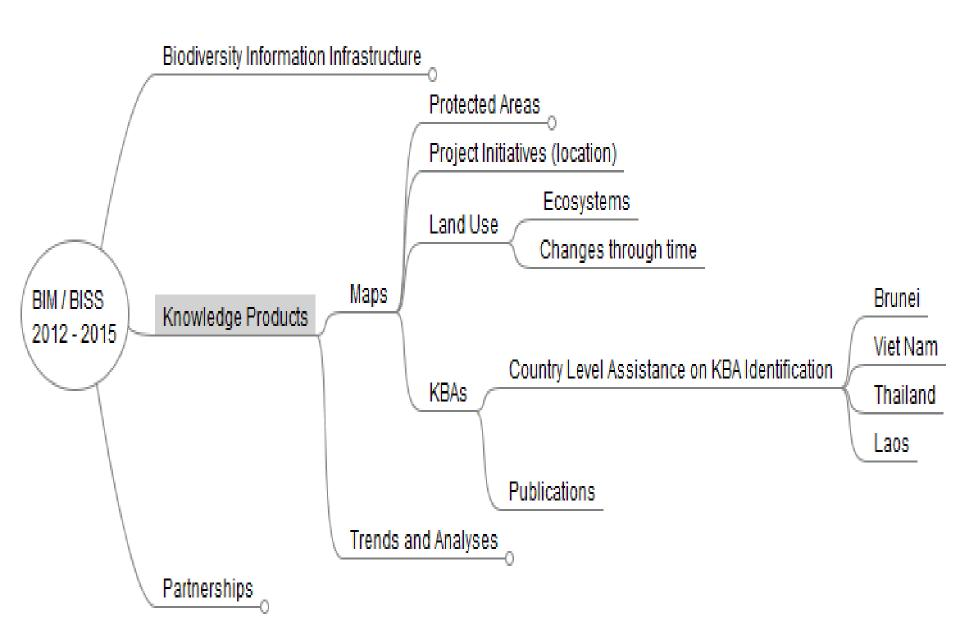
Biodiversity Information Infrastructure

Knowledge Products

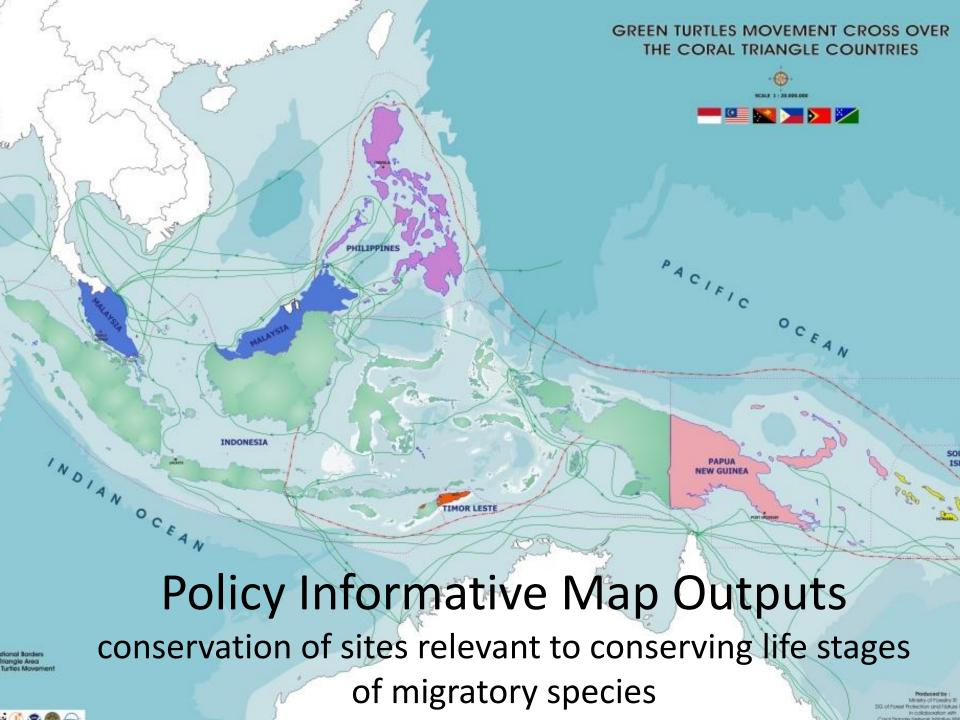
Partnerships

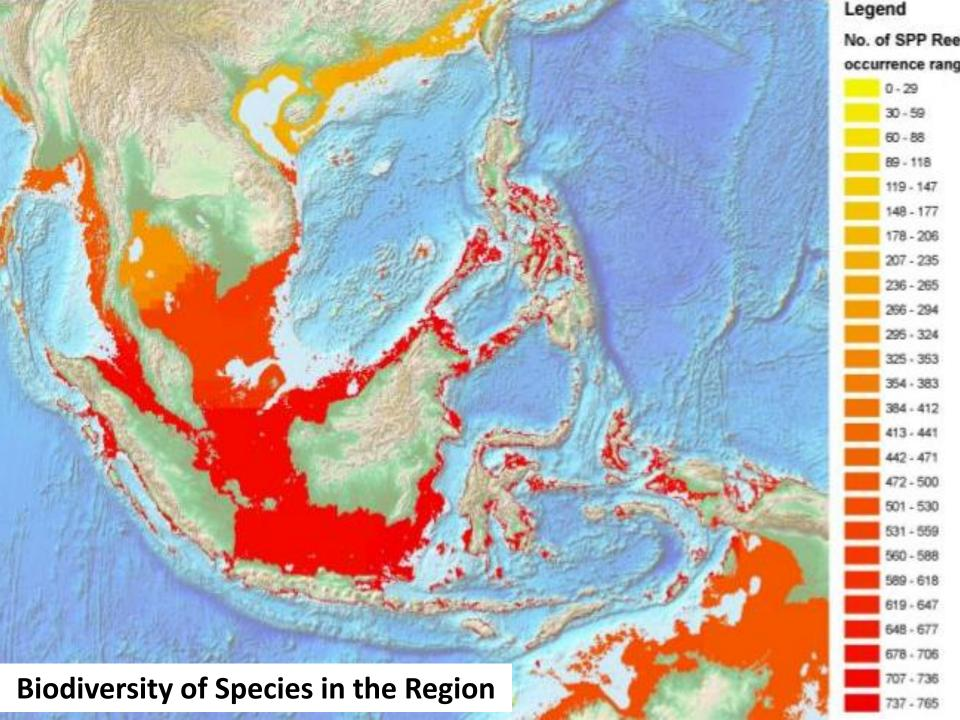


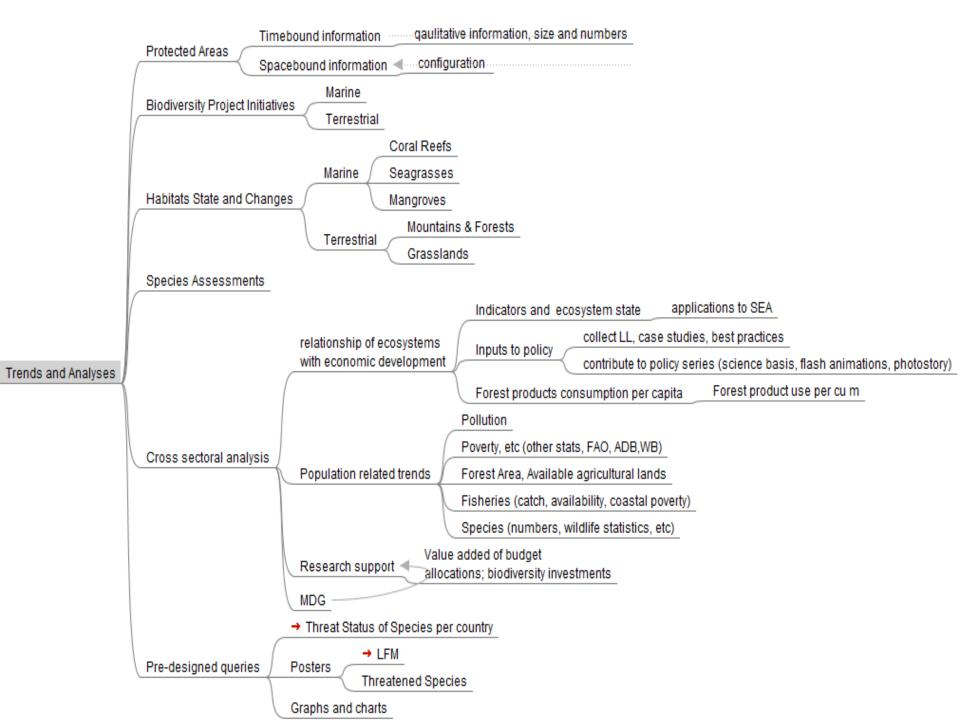





Target Audience	Ecotourism and BD	Protected Areas	АНР	Support to PoWPA (Ga Analysis	BD and Climate Change
AMS					
Ministers/Secretaries (Environment, Budget, Tourism and other BD-related fields	FYI	FYI	FYI	FYI	FYI
Government Law/Policy Decision Makers	FYI	FYI	FYI	FYI	FYI
CHM Managers/Staff				ТО	
PA/Park Managers/Staff	ТО	ТО		ТО	
Technical Experts	то	то		то	
Academic/Research Institutions /Museums, Scientific Communities					
Researchers		то	то	ТО	FYI
Technical Experts		то	то	то	
Instructors		то	то	то	
Students and youth	ТО	то	ТО	ТО	FYI
Scientific community	FYI	FYI	FYI	FYI	FYI
Partners and Donors					
NGOs		то	то		
Government agencies	ТО	то	то	ТО	
Private/Business Sector	FYI	FYI			
Media	FYI				







#### PROTECTED AREAS GAP ANALYSIS IN THE ASEAN REGION



 Compiled from country reports for both terrestrial and marine protected areas gap analyses

 Methodology based on CBD Technical Series No. 24: Closing the

GAP: Creating

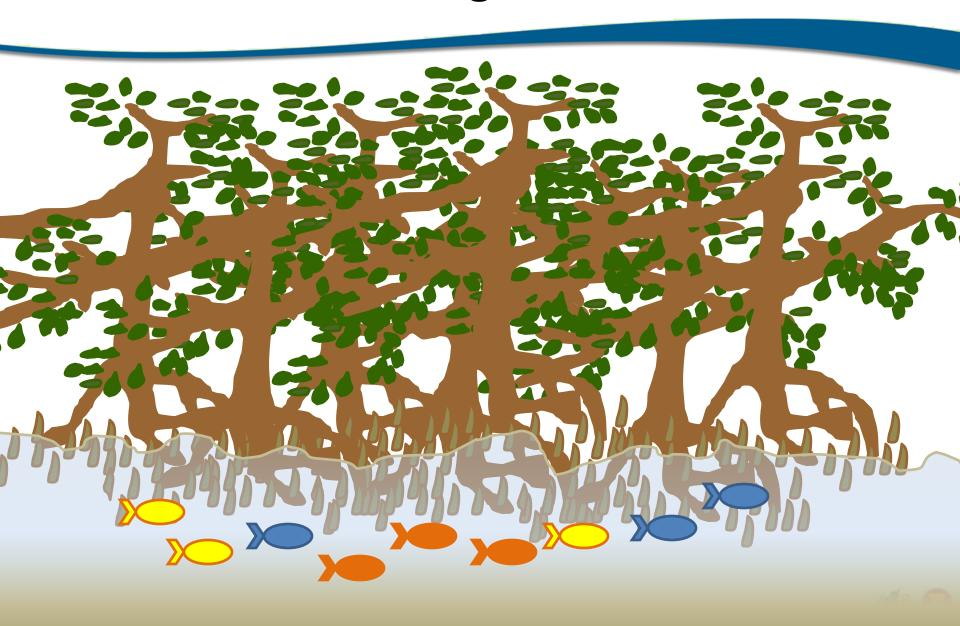
**Ecologically** 

Representative Systems







## Promotion of Mangrove Reforestation



### Conservation of Habitat and Species Interactions





Promote fish harvests at sizes beyond their length at first maturity.

This poster shows the length at first maturity of commercially important fish in the passage. Fish represented here were sourced from the information collected from surveys and through market interviews









## Future Prospects: Nice to have

## Annual / time-bound ecosystem maps for

- Visuals from data for monitoring ecosystem changes
- Policy reference
- PA prioritization at the national and local levels
- MEA Reporting



